"Ile who unherrite the fruit must not destroy its blossom." le ban / hern an weart a sheadhauheas an tonach am blath a mhulleach.



gained this much sought after Geopark status. first Geopark in 2004. In 2007 Lochaber also North West Highlands Geopark became Scotland's

achieve sustainable development. The North West seeking to celebrate their geological heritage and Like ours they are all driven by local communities

> are 55 Geoparks - all endorsed by UNESCO. European Geopark Network. Globally there Our Geopark is one of 32 partners in the

that you enjoy all that our Geopark has to offer. communities and world-class geology. We hope

Highlands Geopark has beautiful scenery, strong

Tel: 44 (0) 1971 SII756 Donald.Mitchell@highland.gov.uk Tel: 44 (0) 1971 SII756

Andy.Summers@highland.gov.uk Tel: 44 (0) ا57ا 844654

Tel: 44 (0) 1854 61 3904 vog.bnsldgid@nsonuQ.yəsbniJ

Wester Ross Ranger:

& children's activities: The Ranger Service for guided walks

and from most accommodation providers. available in local Tourist Information Centre: walking.visitscotland.com for local walks - leaflets about local walks are

www.smoocave.org for history and geology of Smoo cave

Knockan Crag National Nature Reserve trails, schools packs and everything about for on-site guided walks, geological car

Walking, climbing, archaeology, angling, sport, rambling, music, sight-seeing, birdwatching, watersports, wildlife, history, genealogy, quiet and contemplation - and of course - geology. See the

992 & oO oT sgnidT

What is a Geopark?

Getting There

The Geopark is just over an hour's drive from Inverness, along a choice of spectacular routes. There are numerous flights, trains and buses to Inverness. For details about these and routes into the Geopark please see our website.



Accommodation & Local Information

For local accommodation information call into the

Tourist Information Offices in the area:

Durness Tourist Information Office

NWSAIS Office at Kinlochbervie Pier

Or consult the local websites:

North West Highlands GEOPARK Iar-Thuath na Gàidhealtachd

Scotland's First European Geopark





deal to the difference which this geology makes. fauna, our communities and culture - all owe a great past. Our mountains and coasts, our flora and incredible legacy left by an extraordinary geological A Geopark is a place where you will experience the

Where is the Geopark?

The Geopark is located in the far north of the Scottish mainland. It starts at The Summer Isles in Wester Ross and continues northwards through west Sutherland to the north coast. The Geopark extends to the east of Durness, beyond Loch Eriboll, and onto The Moine. The eastern boundary of the Geopark largely follows the Moine Thrust zone, a famous and important geological structure.

Ullapool Inverness •Fort William

www.dumess.org www.kinlochbervie.org

Visit Scotland:

Geopark Contact Details

www.northwest-highlands-geopark.org.uk www.europeangeoparks.org

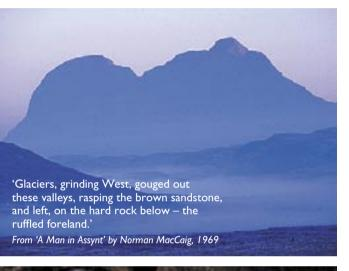





At 3,000 million years old, the rocks at the seashore are even older than the hills - and what hills they are! Where else can you experience a skyline that compares to the ridges of Foinaven and Arkle or classic hills like Suilven or Stac Pollaidh?

In places like this it's not just the eagles or the peregrines that soar. This is the most sparsely populated corner of Europe. Set yourself free in a place with space to spare. Landscapes so ancient our minds cannot begin to grasp the enormity of time wrapped up in these rocks. Quiet glens, windswept summits, aquamarine waves on gilded sands.

Walk away your worries. Stay far from that maddening crowd. Luxuriate in the long light of a spring evening, when night never quite falls. Feel the sting of sea spray from wild winter waves and then take shelter by a fire with a good book and a good dram. Space for you in any season.

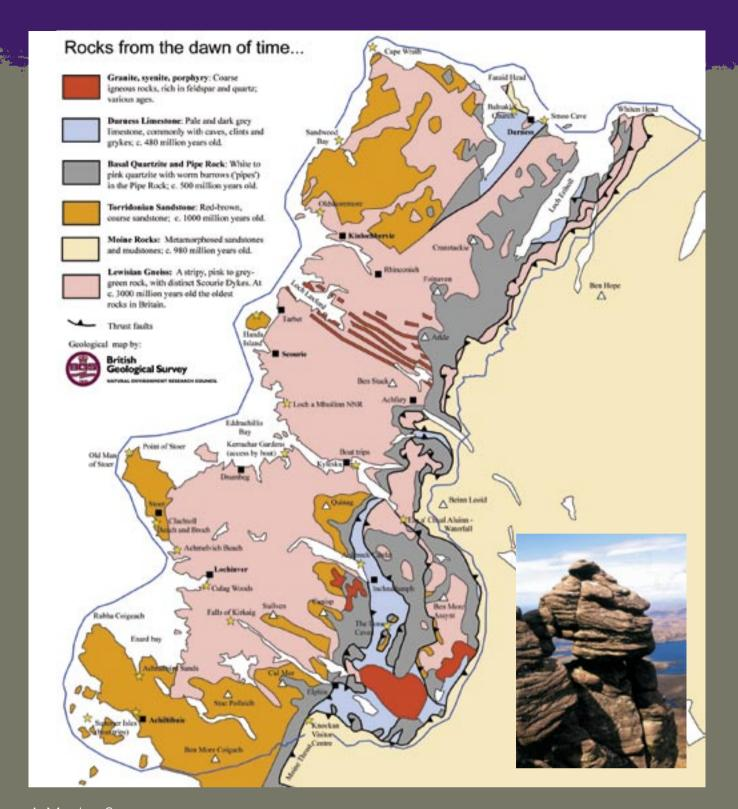




Achiltibuie - Experience the Space. See Achnahaird Sands, cruise round The Summer Isles and visit The Summer Isles Smokehouse. Accommodation, Shops, Petrol Station, Post Office and The Piping School.

Stac Pollaidh - The Geopark's Little Mountain. Great views and a good quality path right to the eastern col.

Visitor Centre at Knockan Crag National Nature Reserve - Visit Knockan and Discover the Planet. The story of Scotland's turbulent past as it journeyed from "pole to pole" - panels, trails and seasonal guided walks.



A Moving Story - Landscapes like these mark the memory and that is due to the difference that geology makes. Over billions of years the continents have drifted around the earth. 500 million years ago Scotland was separated from England and Wales by the ancient lapetus Ocean. For most of the last billion years, Scotland was joined to America and Greenland. They only became separate a mere 60 million years ago when the North Atlantic began to form. Over billions of years' the rocks that now make up the North West Highlands have seen many climates - hot deserts, tropical humidity and several Ice Ages. About 430 million years ago two ancient continents collided creating the British Isles as we know it today - give or take the impact of a few million years of Ice Age. This was the great crunch which created many of the distinctive Scottish mountains. During this time huge sheets of rock were pushed up to 100km to the west, creating the Moine Thrust. This feature confused Victorian geologists who expected to find younger rocks on top of older ones. Instead they found the opposite.

This story can be read in the landscape around you. In the Geopark there is information and interpretation to help you recognise this geological legacy which can be seen in the mountains, from the roadsides, down at the beach, out fishing, in the townships and - at all times - under your feet.

Lochinver. Stroll round the Harbour, walk in Culag Woods, buy gifts and attend a village ceilidh or dance. Accommodation, Shops, Bank, Petrol Station, Post Office and Assynt Visitor Centre with displays and information.

Kylesku. Boat trips and Accommodation. The famous Glencoul Thrust is here and the UK's highest waterfall - Eas an Chual Aluinn.

Scourie. Shop, Post Office, Accommodation, Petrol Station Crafts, a very fine beach, traditional architecture and the famous Scourie Dykes - igneous intrusions of some renown. **Durness - An Ancient Mackay Stronghold**. Shops, Post Office, Petrol Station, Accommodation and Tourist Information Office. Balnakeil Craft Village

and the rare Scottish primrose in the summer. Cape Wrath - A Turning Point. Minibus trips

Cape Wrath - A Turning Point. Minibus trips (summer only) - ferry from Keoldale Pier. The cliffs at Cape Wrath are the highest vertical cliffs in mainland Britain.

Smoo Cave - A Limestone Cavern. One of the

Suilven - Our Classic Inselberg. This 'Island Mountain' is our most distinctive. A long walk in but worth the effort!

The Bone Caves - A Time Capsule for 47,000

Years. Limestone caves where remains of polar bears, reindeer, wolves, brown bear and ancient ancestors have been found.

Inchnadamph National Nature Reserve. Walk

the Traligill Glen. The name means 'Valley of the Trolls' in Norse and the limestone means rare flowers like mountain avens and globe flower.

Drumbeg. Shop, Post Office, Accommodation, Crafts, Picnic site and exceptional views.

Handa Island Bird Sanctuary - Puffins and Clifftop Walks. For the best of the birds visit in the nesting season but don't forget the history, the ghosts and the views either!

Kinlochbervie - Fishing Port. Shops, Crafts, Post Office, Petrol Station and Accommodation. Find Tourist Information at the office at the Harbour.

Sandwood Bay - Isolated Sands and Machair Meadows. A daytrip since it is a 4 hour walk there and back. Rare plants like mountain avens on the machair. Dogs must be kept under strict control largest cave entrances in Britain - Stone Age middens and stalactites. Explore on your own or ask the guide.

